Ticketing information

Ticket type	Wher	e to b	ouy tic	kets
	Selected go card agents and on the Translink website	Translink bus operators ^A	Queensland Rail selected stations	 Translink fare machines
Translink go card A smart card that stores value for travel on Translink services.	~	*	~	~
Translink single # One-way ticket to reach your destination (not return). Final transfers must be made within two hours of ticket issue.		~	~	~

Proof of concession entitlement must be presented upon request or full fare will be charged. Please visit **translink.com.au** for more information including where to buy a go card, or call Translink on **13 12 30**.

- # Further conditions apply for single tickets. Passengers travelling through 4 zones or more will have their final transfer time extended a further 90 minutes in addition to the two hours.



Timetable information

How to read this timetable

- 1. Use the route map to find the two timing points your stop is located between.
- Find these points on the timetable. Your bus is scheduled to arrive between the times shown for these points. For example, if your bus stop is between timing points **1** and **3** on the map, then the bus is scheduled to arrive between the times listed for **1** and **3**.

Please note the times shown are approximate. We advise customers to be at their bus stop at least five minutes before the scheduled departure time.

Travel tips

- 1. Pre-plan your trip at **MyTranslink** app, **translink.com.au** or call **13 12 30**.
- Top up your *go* card or have the correct fare ready before boarding. If you have a concession card, have it ready to show the driver.
- 3. Read the number on the approaching bus to check if it is the one you want.
- 4. Raise your hand so the driver knows to stop.
- 5. On the bus find your seat quickly. If you need to stand, hold onto a handle.
- 6. Ring the bell to let the driver know to stop at the next stop for you to get off. Stay seated until the bus stops and touch off with your *go* card as you get off.
- 7. Wait for the bus to move away and check the road is clear before crossing the road.

C translink

🖨 161

Wishart Outlook to City (express)

Effective from 9 January 2017

Route description

161 Wishart Outlook to City (express) servicing Wishart Outlook, Garden City, Griffith University and City. Operates 7 days.

Due to unforeseen circumstances, details on this timetable may change.



Download the MyTranslink app for the most relevant bus, train, ferry and tram information in the palm of your hand.

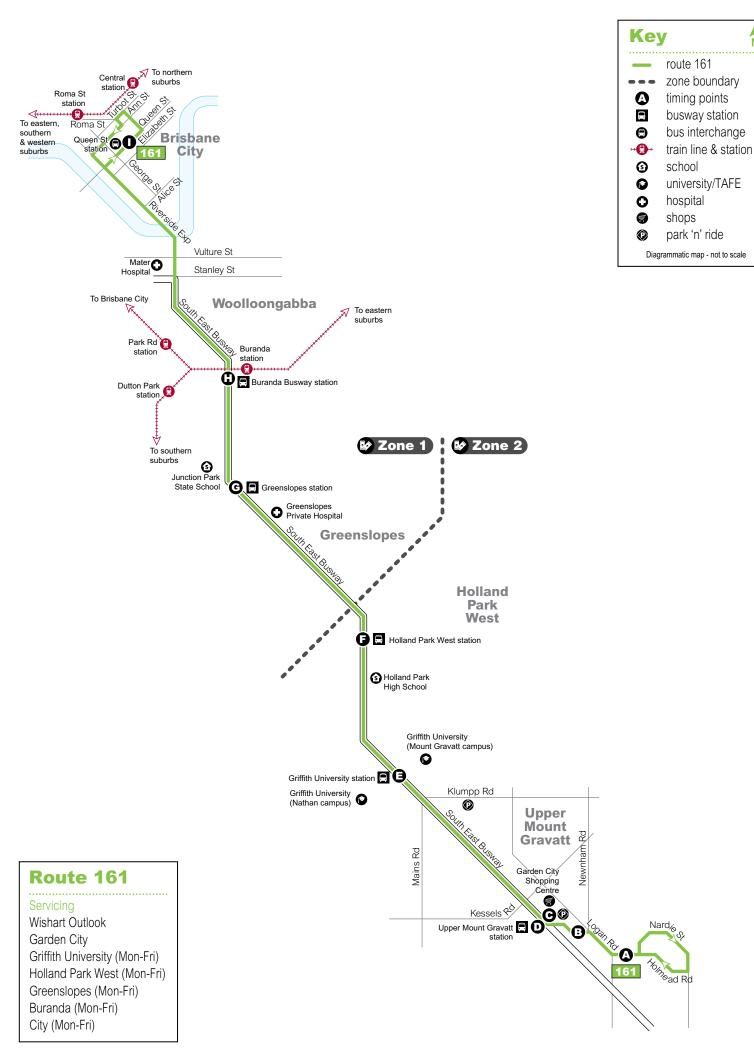




 $\textcircled{\sc 0}$ The State of Queensland (Department of Transport and Main Roads) 2022 Printed May 2022

Dedicated to a better Brisbane





Ñ



Route 161

Wishart Outlook to City (express) servicing Wishart Outlook, Garden City, Griffith University and City

Monday to Friday																			
_{ref} Route number	161	161	161	161	161	161	161	161	161	161	161	161	161	161	161	161	161	161	161
	am	am	am	pm	pm	pm	pm	pm	pm	pm	pm	pm	pm						
Wishart Outlook (Holmead Rd)	6.27	6.57	7.27	7.57	8.27	9.04	9.59	10.59	11.59	12.59	1.59	2.59	4.02	4.33	5.34	6.04	A6.33	A7.30	A8.30
Garden City Depot stop	6.40	7.10	7.40	8.10	8.40	9.17	10.10	11.10	12.10	1.10	2.10	3.10	4.13	4.46	5.47	6.17	A6.42	A7.39	A8.39
D Upper Mount Gravatt station, Garden City	6.43	7.13	7.43	8.13	8.43	9.20	10.12	11.12	12.12	1.12	2.12	3.12	4.15	4.49	5.50	6.20	-	-	-
Griffith University station PL1	6.46	7.16	7.46	8.16	8.46	9.23	10.15	11.15	12.15	1.15	2.15	3.15	4.18	4.51	5.52	6.22	-	-	-
Holland Park West station PL1	6.48	7.18	7.48	8.18	8.48	9.25	10.17	11.17	12.17	1.17	2.17	3.17	4.20	4.53	5.54	6.24	-	-	-
G Greenslopes station PL1	6.50	7.20	7.50	8.20	8.50	9.27	10.19	11.19	12.19	1.19	2.19	3.19	4.22	4.55	5.56	6.26	-	-	-
Buranda Busway station PL1	6.52	7.22	7.52	8.22	8.52	9.29	10.21	11.21	12.21	1.21	2.21	3.21	4.24	4.57	5.58	6.28	-	-	-
City, Queen St station	7.03	7.33	8.03	8.33	9.03	9.40	10.31	11.31	12.31	1.31	2.31	3.31	4.34	5.07	6.08	6.38	-	-	-
G Garden City interchange	-	-	-	-	-	-	-	-	-	-	-	-	-	-	-	•	A6.45	A7.42	A8.42

Wishart Outlook to Garden City servicing Wishart Outlook and Garden City

Saturday, Sunday & public holidays*														
^{map} Route number	161	161	161	161	161	161	161	161	161	161	161			
Wishart Outlook (Holmead Rd)	am S 7.40	am 8.40	am 9.40	am 10.40	am 11.40	рт 12.40	рт 1.40	рт 2.40	рт 3.40	рт 4.40	рт 5.40			
Garden City Depot stop	S 7.49	8.49	9.49	10.49	11.49	12.49	1.49	2.49	3.49	4.49	5.49			
Garden City interchange	S 7.52	8.52	9.52	10.52	11.52	12.52	1.52	2.52	3.52	4.52	5.52			


Explanations

Bus does not travel via this location.

A On Monday to Friday evening, all day Saturday, Sunday and public holidays, route 161 operates between Wishart Outlook and Garden City Bus Interchange only.

S Bus operates on Saturday only.

Public holidays - generally, a Sunday timetable will operate on most gazetted public holidays. Please visit translink.com.au or call 13 12 30 for confirmation of public holiday timetables.



For weekend connections to the City, transfer to route 111 operating at frequent intervals from Garden City.



Route

61

City to Wishart Outlook (express)

servicing City, Griffith University, Garden City and Wishart Outlook

Monday to Friday																
^{ap} Route number	161	161	161	161	161	161	161	161	161	161	161	161	161	161	161	161
	am	am	am	am	pm	pm	pm	pm	pm	pm	pm	pm	pm	pm	pm	pm
City, Queen St station 1i	8.37	9.32	10.32	11.32	12.32	1.32	2.32	3.35	4.05	-	5.06	5.36	6.06	-	-	
Buranda Busway station PL2	8.49	9.44	10.44	11.44	12.44	1.44	2.44	3.47	4.17	-	5.18	5.48	6.18	-	-	
Greenslopes station PL2	8.51	9.46	10.46	11.46	12.46	1.46	2.46	3.49	4.19	-	5.20	5.50	6.20	-	-	
Holland Park West station PL2	8.53	9.48	10.48	11.48	12.48	1.48	2.48	3.51	4.21	-	5.22	5.52	6.22	-	-	
Griffith University station PL2	8.55	9.50	10.50	11.50	12.50	1.50	2.50	3.53	4.23	-	5.24	5.54	6.24	-	-	
Upper Mount Gravatt station, Garden City	8.58	9.53	10.53	11.53	12.53	1.53	2.53	3.56	4.27	-	5.28	5.58	6.27	-	-	
Garden City Interchange I	-	-	-	-	-	-	-	-	-	B4.58	-	-	-	B7.24	B8.24	B9.
Garden City Depot stop	9.01	9.56	10.56	11.56	12.56	1.56	2.56	3.59	4.30	B5.02	5.31	6.01	6.30	B7.27	B8.27	B9.
Wishart Outlook (Holmead Rd)	9.04	9.59	10.59	11.59	12.59	1.59	2.59	4.02	4.33	B5.06	5.34	6.04	6.33	B7.30	B8.30	B9.
Wishart Outlook (Holmead Rd app Logan Rd)	9.10	10.04	11.04	12.04	1.04	2.04	3.04	4.07	4.39	B5.13	5.40	6.10	6.39	B7.36	B8.36	B9.

Garden City to Wishart Outlook servicing Garden City and Wishart Outlook

Saturday, Sunday & public holidays*

^{map} _{ref} Route number	161	161	161	161	161	161	161	161	161	161	161		
	am	am	am	am	am	pm	pm	pm	pm	pm	pm		
Garden City Interchange I	S 7.35	8.35	9.35	10.35	11.35	12.35	1.35	2.35	3.35	4.35	5.35		
Garden City Depot stop	S 7.37	8.37	9.37	10.37	11.37	12.37	1.37	2.37	3.37	4.37	5.37		
Wishart Outlook (Holmead Rd)	S 7.40	8.40	9.40	10.40	11.40	12.40	1.40	2.40	3.40	4.40	5.40		

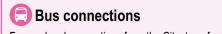
Explanations

- Bus does not travel via this location.

B On Monday to Friday evening, all day Saturday, Sunday and public holidays, route 161 operates between Garden City Bus Interchange and Wishart Outlook only. All services to Wishart Outlook will service the full loop.

S Bus operates on Saturday only.

* Public holidays - generally, a Sunday timetable will operate on most gazetted public holidays. Please visit **translink.com.au** or call **13 12 30** for confirmation of public holiday timetables.



For weekend connections from the City, transfer from route 111 operating at frequent intervals at Garden City.